GUIDELINES FOR SURFACE COLLECTION OF MINERALS 2020

STANDARDS OF SURFACE COLLECTION

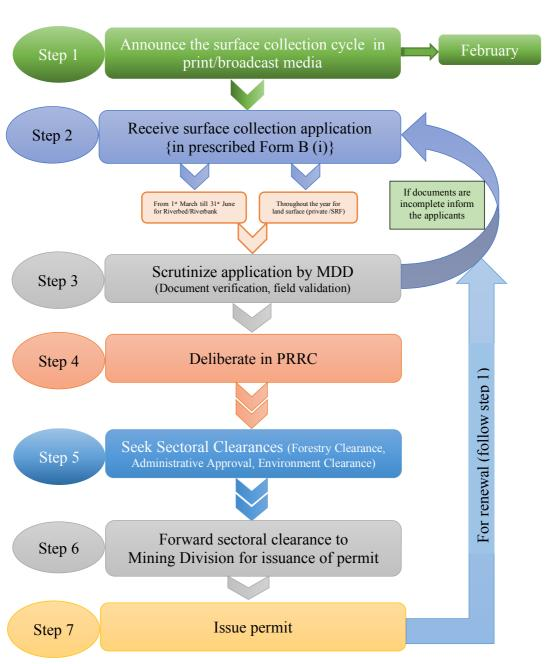
- 1. Surface collection of minerals shall be permitted only in areas where materials are lying on land surface, riverbanks or riverbeds.
- 2. In this Guideline, the surface collection season for minerals on riverbeds, riverbanks and land shall for a period of 1 year.
- 3. The Surface Collection Permit of minerals on earmarked riverbeds and riverbanks shall not be renewable
- 4. Notwithstanding Clause 3 of this Guidelines, other permits shall be renewed for not more than one term subject to no application from other applicants in the same area and fulfillment of requirements for renewals as specified under Clause 25 of this Guideline.
- 5. The Department shall maintain and update inventory of all potential riverbanks and riverbeds for surface collection of minerals, and earmark riverbeds and riverbanks.
- 6. The maximum area for surface collection of minerals and stones in riverbeds and riverbanks to a person shall not exceed 7.5 acres.
- 7. The use of machineries in surface collection of mineral shall be confined to removal of boulders buried up to a depth of 2 meters.
- 8. The permit holder shall not transfer, sublet or contract out the Surface Collection Permit to any other person.
- 9. Any permit holder violating the Clause 8 of this Guidelines, the permit shall be terminated and the permit holder shall be barred from applying for surface collection for next 3 years.
- 10. The Department shall allow sale of minerals generated from approved land developmental activities.
- 11. The permit holders shall reclaim and maintain proper channels in excavated area to ensure natural flow of water while undertaking surface collection of minerals in riverbeds and riverbanks.

CHAPTER 2 GENERAL APPLICATION

- 12. A person shall apply for the for surface collection of minerals to the Department of Geology and Mines in person as prescribed in Form B(i) of this Guidelines.
- 13. The Department of Geology and Mines shall receive application for surface collection from riverbank and riverbed from 1st March to 30th June and shall be permitted for surface collection for a year.
- 14. A person may apply for surface collection on the surface of the land at any time of the year and shall be permitted for surface collection for a year.
- 15. The Mineral Development Division shall scrutinize the application received under Clause 12 of this Guidelines considering the requirements as prescribed in application Form B(i).
- 16. In line with Clause 15 of this Guidelines, Mineral Development Division shall accept or reject the application.
- 17. For the complete application, the Mineral Development Division shall:
 - a. direct the concerned Regional Office of the Department to conduct feasibility study of proposed surface collection site where the area is vacant within 1 working days; or
 - b. seek directives of Project Proposal Review Committee (PPRC) where the area is earmarked by the Department or the area is allotted or processed for other applicants. The Mineral Development Division shall convey the decision of PPRC to the applicant in writing.
- 18. The Regional Office of the Department shall visit the proposed surface collection site to verify the feasibility and submit a report in format prescribed under Annex II of this Guidelines to the MDD within 5 working days.
- 19. The MDD shall review the feasibility study report and present with recommendation on approval of allotment to the PPRC within 5 working days from the receipt of the report from the Regional Office.
- 20. On approval of allotment by PPRC, the Department shall seek, within 1 working day, the:
 - a. Forestry and Environmental Clearance from the Department of Forest and Park Services;
- 21. On rejection of allotment by PPRC, the MDD shall inform the applicant in writing within 1 working day.
- 22. Upon obtaining all the clearances, the MDD shall forward related documents to the Mining Division for issuance of the Surface Collection Permit within 1 working day.
- 23. The Mining Division shall issue Surface Collection Permit as prescribed in Annex III of this Guidelines for a period of 1 year within 2 working days on receipt of intimation from MDD.

- 24. A surface collection permit holder shall apply for the renewal of surface collection permit to the Department of Geology and Mines in person as prescribed in Form B(i) of Annex I of this Guidelines in the month of February along with latest Tax Clearance Certificate.
- 25. The Department on behalf of the applicant shall seek renewal of Forestry Clearance and Environmental Clearance from the Department of Forest and Park Services.
- 26. The Department may renew the permit for surface collection based on feasibility of the site and past performance of the permit holder.

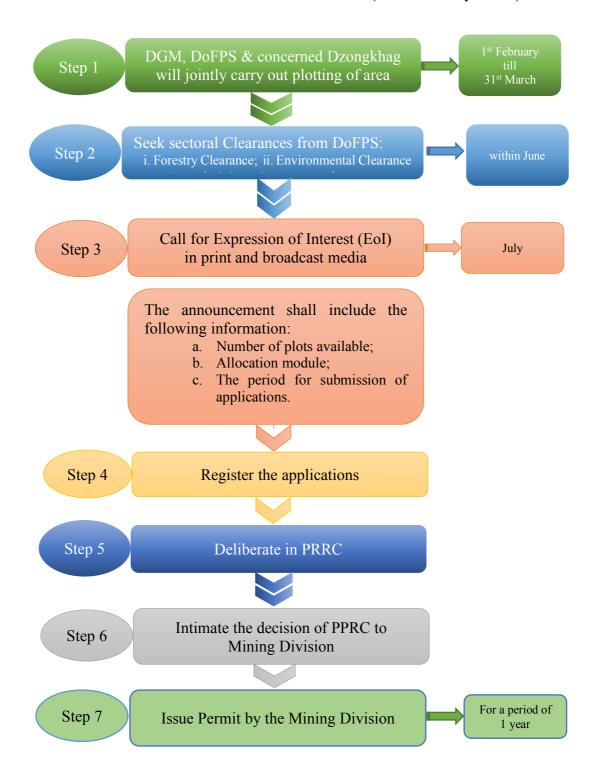
Flow Chart for Surface Collection of Minerals (General Application)



SURFACE COLLECTION OF MINERALS FROM ACTIVE RIVERBEDS AND RIVERBANKS EARMARKED BY THE DGM

- 27. The DGM shall undertake feasibility study on those active riverbeds and riverbanks for surface collection of minerals.
- 28. The DGM in collaboration with the concerned dzongkhag administration and Department of Forest and Park Services shall jointly carryout plotting of those active riverbeds and riverbanks in the month of February and March.
- 29. The DGM shall seek Forestry and Environmental Clearance from the Department of Forest and Park Services.
- 30. All the clearances shall be sought and obtained by the end of June.
- 31. Upon obtaining all the necessary clearances, DGM shall call for expression of interest for surface collection of minerals in a particular riverbeds and riverbanks through broadcast or print media. The announcement shall include the following information:
 - a. Number of plots available;
 - b. Allocation module; and
 - c. The period for submission of applications.
- 32. Start date for submission of application shall be two weeks from the date of announcement and shall be kept open for 10 working days.
- 33. Any interested person shall submit the application in prescribed Form B(i) of this Guidelines to the Department of Geology and Mines in person within the given period.
- 34. The Department of Geology and Mines shall receive all application till the last date of the submission and MDD shall scrutinize the application received under Clause 33 of this Guidelines, and submit the recommendations along with allocation to the PPRC.
- 35. The PPRC shall review the recommendations of the MDD and decide on allotment.
- 36. Upon obtaining approval for allotment from the PPRC, the MDD shall forward related documents to the Mining Division for issuance of the Surface Collection Permit within 1 working day.
- 37. The Mining Division shall issue Surface Collection Permit as prescribed in Annex III of this Guidelines for a period of 1 year within 2 working days on receipt of intimation from MDD.
- 38. The permits issued under Clause 37 of this Guidelines shall not be renewable.

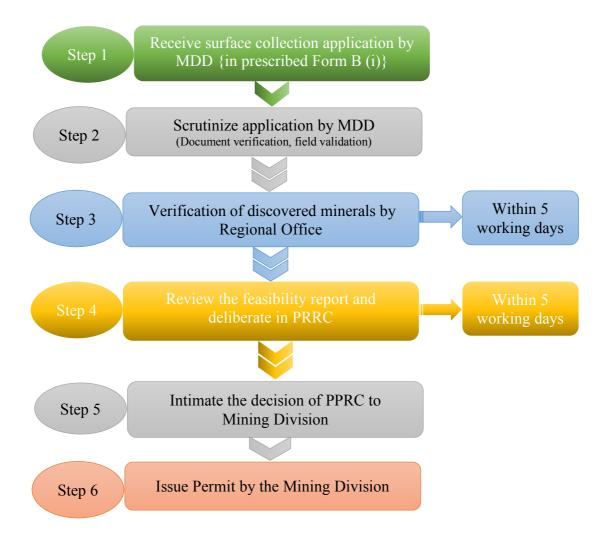
Flow Chart for Surface Collection of Minerals (earmarked by DGM)



COLLECTION OF MINERALS FROM EXCAVATION FOR LAND DEVELOPMENT

- 39. A person may discover minerals while undertaking approved land developmental activities for agriculture or construction related excavations in the private registered land or SRF land.
- 40. A person shall apply for sale of minerals discovered to the Department of Geology and Mines in person as prescribed in Form B(i) of this Guidelines along with approval for land development from the concerned authority.
- 41. The Mineral Development Division shall scrutinize the application received under Clause 40 of this Guidelines.
- 42. The Mineral Development Division shall direct the concerned Regional Office of the Department to verify the discovered minerals within 1 working day.
- 43. The Regional Office of the Department shall visit the proposed land development site and submit a report in format prescribed under Annex II of this Guidelines to the MDD within 5 working days.
- 44. The MDD shall review the verification report and present with recommendation to the PPRC within 5 working days from the receipt of the report from the Regional Office.
- 45. The MDD shall forward related documents to the Mining Division for issuance of the Permit for Sale of mineral within 1 working day.
- 46. The Mining Division shall issue Permit for Sale of mineral as prescribed in Annex IV of this Guidelines within 2 working days on receipt of intimation from MDD.

FLOW CHART FOR COLLECTION OF MINERALS FROM EXCAVATION FOR LAND DEVELOPMENT



MONITORING OF SURFACE COLLECTION

- 47. The concerned Regional Office shall carryout the following monitoring activities:
 - a. Ensure that the permit holder executes operation only within the approved area and prescribed depth of 2 metres;
 - b. Inspect the requisite permit for transport and sale of minerals;
 - c. Conduct monitoring to ensure compliance to terms and conditions of Permit, Forestry Clearances and Environmental Clearance;
 - d. Conduct monitoring to ensure compliance to standards of Guidelines for Surface Collection of Minerals 2020;
 - e. Issue Transport Permit for dispatch of minerals;
 - f. Ensure that all mitigation works are carried out to reduce the environmental and social impacts; and
 - g. Any other works assigned by the Head Office.
- 48. The concerned Regional Office shall submit monthly report to the Head Office on production, export and operation of the surface collection.



For Official Use					
Application ID No.:					
Date received:					
Annex 1 – Form B (i)					
Application for Surface Collection of Minerals					

Application type (tick)	New				Rene	wal			
Types of Surface Collection (tick)	DGM Earmarked		General Application	on			Land do	evelopment	
APPLICANT DETA	ILS								
a. INDIVIDUAI	LS								
Title (tick)	Mr.	Mrs.	Ms.	Dasho)	Dr	,	Others	1
Name									
Postal Address									
Telephone No.:]	Mobile No.	:				
CID No.:]	Email ID:					
b. ENTITY (lice	nsed firms,	institutions	s, organiz	zations, c	omm	unities	, etc)		
Name									
Postal Address									
Telephone No.:				Mobile No).:				
License No. where applicable				Email ID	:				
DETAILS OF PROP		FACE CO							
Type of Minerals (tick)	Dolomite	Limestone	Talcose phyllite	Phyllite	Ci	lay G	ypsum	Others (specify)	
Place/village:				Gewog:					
Dungkhag:				Dzongkha	ıg:				
Collection site (tick)	Land surface	е				iverbeds iverbank			
Proposed area (Acre)									
Land ownership	SRF (Acre)				Pr	rivate (A	cre)		
Number of surface collect	ion permits in l	nand							
Number of application un-	der process								

DECLARATION

I hereby declare that the information provided herewith are true to the best of my knowledge and in the event of false or misleading information, I shall be liable for any action under the Mines and Minerals Management Act and Rules and Regulations thereof.

SIGNATURE OF THE APPICANT				
Signature				
Date:				
Place:				

Required documents:

Sl. No.	Documents	Appendix No.	Tick (√) mark if enclosed
1	Google location map with polygon of proposed site and coordinates	A	
2	Consent for use of private land from land owner (if applicable)	В	
3	Copy of CID in case of individual and business license in case of firm or company	C	
4	Copy of latest Tax Clearance Certificate in case of licensed business firm or company	D	
5	Approval for land development from concerned authority	E	

Note:

- Appendix A, B, C and D is applicable to application for surface collection of minerals from riverbed, riverbanks and land surface; and For land development, only Appendix C and E are required. i.
- ii.

याऱ्या.ट्टायायोध्रेटालयायिट्या ह्यासीय यञ्चेत्राक्षेत्रास्त्र्यापयी

Ministry of Economic Affairs Department of Geology and Mines Thimphu

FEASIBILITY STUDY REPORT ON SURFACE COLLECTION OF MINERALS

Regional Office:

1.	Details of app	olicant:						
	Name of appl	icant:						
	Postal address	S:						
	Mobile No.: .							
2.	Location of th	he proposed su	rface collection	site:				
	Place name/vi	illage:						
	Gewog:							
	Dzongkhag:							
<i>3</i> .	Assessment re	eport of the tea	m:					
j			are available at the applicant)?		osed surface co	ollection	n site (area	with
	a. Lii	mestone	b. Dolomit	te	c. Gypsum		d. Talc	
	e. Ta	lcose phyllite	f. Phyllite					
	g. Ot	hers (specify).						
ii	i. Briefly o	lescribe on t	he availability	of the	minerals in	the	proposed	area.
M	Minerals Approximate quantity MT			Com	position %	Siz	ze distributi	ion
		I						

यःर्रग्रन्तरायान्तर्यान्त्रम् व्रेयःस्या यञ्चेत्रःस्याःस्याप्या

Ministry of Economic Affairs Department of Geology and Mines Thimphu

iii. Likely impact of the proposed surface collection with reference to:

	Name	Distance(m)	Direction	Impact (describe the impact, if YES)
Roads				
Agriculture				
Human				
settlement				
Water bodies				
Health and				
safety to the				
community				
Others(specify)				

	Recommendation of the Inspection team:
•••	
•••	
•••	
•••	
•••	
•••	
Su	bmitted by:

Name and Signature of the Team

Required attachments:

- i. Photographic evidence of surface collection site.
- ii. Samples, where relevant.

यः द्रवाः स्टान्यः वान्त्रः स्ट्रवाः यक्षेत्रः क्षेत्रः स्ट्रवः विकाः स्ट्रवः

Ministry of Economic Affairs Department of Geology and Mines Thimphu

VERIFICATION REPORT ON COLLECTION OF MINERALS FROM LAND DEVELOPMENT

Regional Office:

1.	Details of app	olicant:							
	Name of appl	icant:							
	Postal address	3:	• • • • • • • • • • • • • • • • • • • •						
	Mobile No.: .								
	Application N	lo.:							
2.	Location of th	he collection site:							
	Place name/vi	llage:							
	Gewog:								
	Dzongkhag:								
3.	Assessment re	eport of the team:							
i		es of minerals are es proposed by the			oposed surfac	ce col	lectio	n site (area	with
	a. Liı	mestone	b. Dolomit	e	c. Gypsu	m		d. Talc	
	e. Ta	lcose phyllite	f. Phyllite						
	g. Ot	hers (specify)							
ii	. Briefly d	lescribe on the	availability	of t	the minerals	in	the	proposed	area.
M	linerals	Approximate qu MT	uantity in	Co	omposition %)	Siz	ze distributi	ion
							•		

Ministry of Economic Affairs Department of Geology and Mines Thimphu

4.	Recommendation of the Inspection team:	Yes	No	
	If No, justify:			
•••			 	
•••			 	• • • • • • • • • • • • • • • • • • • •
•••			 	
•••			 	
Su	bmitted by:			

Name and Signature of the Team

Required attachments:

- i. Photographic evidence of land development site.
- ii. Samples, where relevant

यःद्रवाःन्ट्र्यःयानेत्रः स्वयःस्व

Ministry of Economic Affairs Department of Geology and Mines Thimphu

Annexure IV

Permit No.:		Date:
Application Number:		
Types of Surface Collection:	DGM Earmarked	General Application
	Surface collection Po	ermit
 Details of the permit holder a. Name: b. CID/License No.: c. Postal Address Details of Permit a. Mineral (s): b. Location: Place: 		ewog:
Dzongkhag c. Area (acres): d. Period Start date: Duration:		d date:
3. Permit terms and conditio		

- To collect, lift and despatch above mentioned minerals permitted from the approved area only;
- b. Not excavate beyond the prescribed depth in the Surface Collection Guideline 2020;
- c. To pay the Royalty and Mineral rent at the prescribed rate in advance;
- d. To produce a copy of revenue receipts of Royalty and Mineral rent payment to the respective Regional Office of DGM;
- e. To transport the minerals with a valid Transport Permit issued by the DGM only;
- f. Not transfer, sublet or contract out the permit to any other person;
- g. To abide by the provisions of the Mines and Mineral Management Act 1995 and Mines and Mineral Management Regulation 2002, and Guidelines for Surface Collection of Minerals 2020;
- h. To comply with OHS specified under the Labour and Employment Act of Bhutan 2007; and
- i. To comply with terms and conditions of the Forestry Clearance and Environmental Clearance.

Chief Engineer Mining Division

यःत्रवाःन्नः यानेत्रः स्वाधन्यः स्वयःस्व वाक्ष्वः स्वयः स्वयः स्वयः स्वयः

Ministry of Economic Affairs Department of Geology and Mines Thimphu

1	ทท	PYI	แหล	· I/
\mathcal{A}	m	ν_{XI}	$u r \nu$	'

Permit No.:	Date:
Application Number:	
Types of Surface Collection: Land development	
Permit for Sale	of minerals
1. Details of the permit holder	
a. Name:	
b. CID/License No.:	
c. Postal Address	
2. Details of Permit	
a. Mineral (s):	
b. Location:	
Place:	Gewog:
Dzongkhag	-
c. Period	
Start date:	End date:
Duration:	

3. Permit terms and condition:

- a. To lift and despatch above mentioned minerals stocked while undertaking approved land developmental activity only;
- b. Not excavate beyond the depth as approved in land development plan by the concerned authority;
- c. To pay the Royalty and Mineral rent at the prescribed rate in advance;
- d. To produce a copy of revenue receipts of Royalty and Mineral rent payment to the respective Regional Office of DGM;
- e. To transport the minerals with a valid Transport Permit issued by the DGM only; and
- f. To abide by the provisions of the Mines and Mineral Management Act 1995 and Mines and Mineral Management Regulation 2002, and Guidelines for Surface Collection of Minerals 2020.

Chief Engineer Mining Division